Material Amendments

Draft Mayo
County Development
Plan

Volume III

Book of Maps





Report Format

These amendments are presented in 4 no. separate documents:

Volume 1: Written Statement & Volume 2: Development Management Standards

Amendments to the Written Statement and Development Management Standards of the Draft Mayo County Development Plan 2021-2027

Volumes 3: Book of Maps

Amendments to the Land Use Zonings of the Draft Mayo County Development Plan 2021-2027.

Volume 4: Supporting Documents

Amendments to the Housing Strategy / Housing Needs Demand Assessment (HNDA)

Volume 5: Environmental Assessments

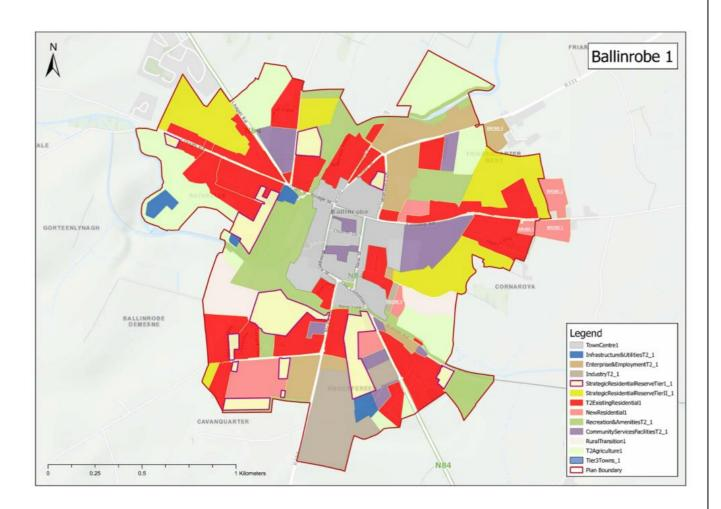
Amendments to Volume 4: Strategic Environmental Assessment, Natura Impact Report and Strategic Flood Risk Assessment.

Contents

Tier II: Ballinrobe	1
Tier II: Béal an Mhuirthead (Belmullet)	9
Tier II: Claremorris	11
Tier II: Swinford	22
TIER III Self- Sustaining Towns	32
Tier III: Balla	33
Tier III: Killala	34
Tier III: Kiltimagh	40
TIER IV Rural Settlements	43
Tier IV: Ballindine	44
Tier IV: Ballycastle	45
Tier IV: Bangor Erris	46
Tier IV: Belcarra	48
Tier IV: Bellyvary	50
Tier IV: Bohola	51
Tier IV: Bunnyconnellan	52
Tier IV: Cong	53
Tier IV: Doohoma	54
Tier IV: Gob an Choire (Achill Sound)	55
Tier IV: Irishtown	56
Tier IV: Kilkelly	57
Tier IV: Kilmaine	58
Tier IV: Lahardane	59
Tier IV: Mulranny	60
Tier IV: Shrule	61
Tier IV: Turlough	62
Tier V: Rural Countryside	63
Tier V: Aghagower	64
Tier V: Aghamore	65
Tier V: Attymass	66
Tier V: An Geata More (Binghamstown)	67
Tier V: Ballycroy	68
Tier V: Ballyglass	69

Tier V: Ballyheane	70
Tier V: Bekan	71
Tier V: Breaffy	72
Tier V: Brickens	73
Tier V: Carnacon	74
Tier V: Carracastle	75
Tier V: Carrowteige	76
Tier V: Corclough	77
Tier V: Cross	78
Tier V: Crossboyne	79
Tier V: Dugort	80
Tier V: Eachleim (Aghleam)	81
Tier V: Gaoth Saile (Geesala)	82
Tier V: Glenamoy	83
Tier V: Glenhest/Cloondaff	84
Tier V: Glenisland	85
Tier V: Hollymount	86
Tier V: Islandeady	87
Tier V: Inver	88
Tier V: Kilmovee	89
Tier V: Knockmore	90
Tier V: Mayo Abbey	91
Tier V: Moygownagh	92
Tier V: Moyne (Kilmeena)	93
Tier V: Parke	94
Tier V: Partry	95
Tier V: Pollathomish	
Tier V: Roundfort	97
Tier V: The Neale	98
Tier V: Tourmakeady	99

Tier II: Ballinrobe



The above Land Use Zoning Map illustrates the proposed zoning changes, they are listed below:

BROBE1 – Rezone lands from Agricultural/Unzoned to New Residential along Convent Road
 BROBE 2 – Rezone lands to east of Corr na gCloch along Cornaroya from New Residential to Industry.

BROBE 3 - Rezone lands along R331 (Hollymount Road) from Unzoned Lands to Enterprise & Employment.

Proposed Amendment Tier II BROBE 1		
Section	Heading	Map Ref
Tier II: Self-Sustaining Growth Towns	Ballinrobe	BE 1

Rezone lands along Convent Road from Agricultural & unzoned lands outside the town boundary to New Residential.



ZONING AS PER CE REPORT

PROPOSED MATERIAL AMENDMENT

Proposed Amendment Tier II BROBE 2		
Section	Heading	Map Ref
Tier II: Self-Sustaining Growth Towns	Ballinrobe	BE 1

Rezone lands to east of Corr na gCloch along Cornaroya from New Residential to Industry.



ZONING AS PER CE REPORT

PROPOSED MATERIAL AMENDMENT

Proposed Amendment Tier II BROBE 3		
Section	Heading	Map Ref
Tier II: Self-Sustaining	Ballinrobe	BE 1
Growth Towns		

Rezone lands along R331 (Hollymount Road) from Unzoned Lands to Enterprise & Employment.



ZONING AS PER CE REPORT

PROPOSED MATERIAL AMENDMENT

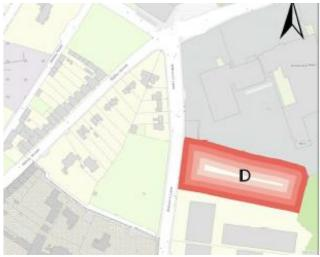
Proposed Amendment Tier II BROBE 4		
Section	Heading	Map Ref
Tier II: Self-Sustaining	Ballinrobe	BE 2
Growth Towns		

Create an additional Opportunity Site on unzoned lands along Bog Road.



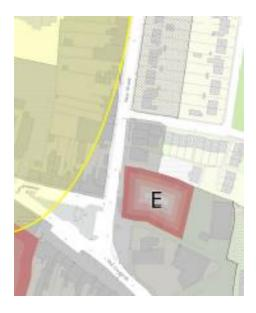
Proposed Amendment Tier II BROBE 5		
Section	Heading	Map Ref
Tier II: Self-Sustaining Growth Towns	Ballinrobe	BE 2

Create an additional new Opportunity Site on Enterprise & Employment Lands along Watson's Lane.



Proposed Amendment Tier II BROBE 6		
Section	Heading	Map Ref
Tier II: Self-Sustaining	Ballinrobe	BE 2
Growth Towns		

Create an additional Opportunity Site on Town Centre zoned lands along New Street.



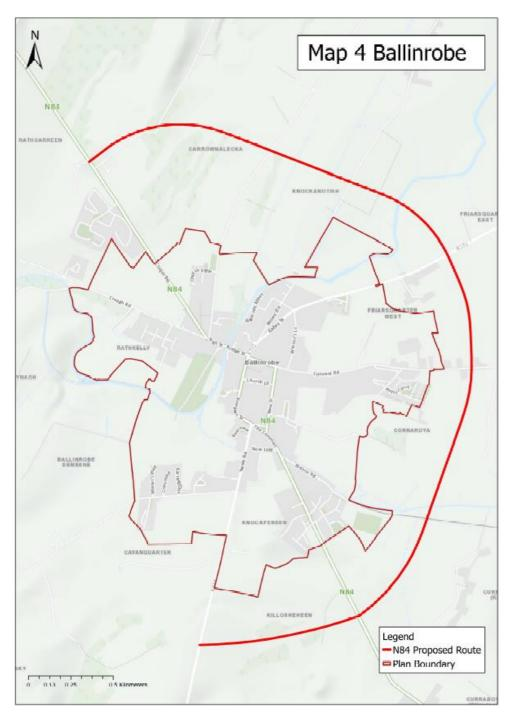
Proposed Amendment Tier II BROBE 7		
Section	Heading	Map Ref
Tier II: Self-Sustaining Growth Towns	Ballinrobe	BE 2

Create an additional Opportunity Site on Town Centre zoned lands along Neale Road and New Line



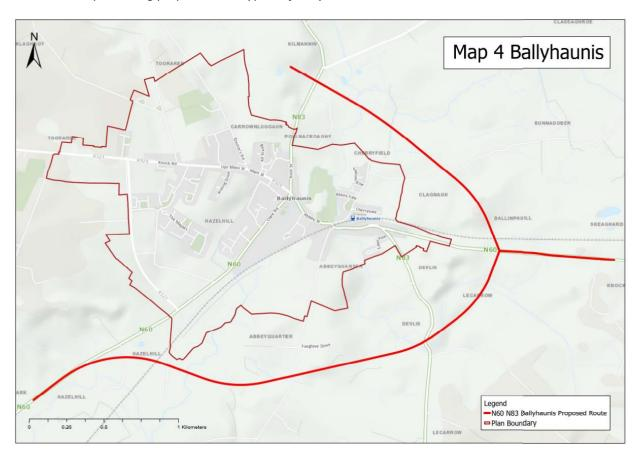
Proposed Amendment Tier II BROBE 7		
Section	Heading	Map Ref
Tier II: Self-Sustaining	Ballinrobe	BE 4
Growth Towns		

Insert new map outlining proposed N84 Bypass of Ballinrobe as shown below:



Proposed Amendment Tier II BHAUN 1		
Section	Heading	Map Ref
Tier II: Self-Sustaining	Ballyhaunis	BS 4
Growth Towns		

Insert new map outlining proposed N83 Bypass of Ballyhaunis as shown below:



Béal an Mhuirthead 1 Legend TownCentre1
Infrastructure&UtilitiesT2_1
Enterprise&EmploymentT2_1
IndustryT2_1
StrategicResidentialReserveTie StrategicResidentialReserveTierII_1
T2ExistingResidential1 NewResidential1

Recreation&AmenitiesT2_1 CommunityServicesFacilitiesT2_1 RuralTransition1 T2Agriculture1
Plan Boundary 0.1 0.2

Tier II: Béal an Mhuirthead (Belmullet)

The above Land Use Zoning Map illustrates the proposed zoning change, it is listed below:

BMUL 1 – Rezone lands from Rural Transition Zone to Enterprise & Employment

Proposed Amendment Tier II BMEL 1		
Section	Heading	Map Ref
Tier II: Self-Sustaining	Beal an Mhuirthead	BT 2
Growth Towns	(Bellmullet)	

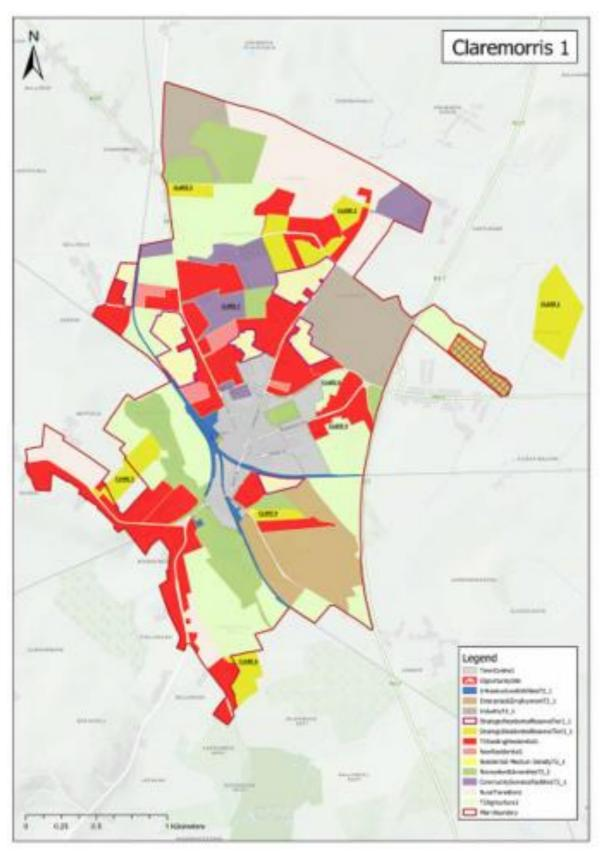
Rezone lands along the L52851 from Rural Transition Zone to Enterprise & Employment



ZONING AS PER CE REPORT

PROPOSED MATERIAL AMENDMENT

Tier II: Claremorris



The above Land Use Zoning Map illustrates the proposed zoning changes, they are listed below:

CLARE 1 – Rezone lands in Drumkeen from unzoned lands to Strategic Residential Reserve Tier II.

CLARE 2 – Rezone lands adjoining Cluain Aoibhinn accessed from the Knock Road from Rural Transition Zone to Strategic Residential Reserve Tier II.

CLARE 3 – Rezone lands along the N60 from Agriculture to Strategic Residential Reserve Tier II.

CLARE 4 – Rezone lands north of Clareville from Recreation & Amenities to Strategic Residential Reserve Tier II.

CLARE 5 – Rezone lands between Mayfield and Mayfield lake from unzoned lands/existing residential & agriculture to Strategic Residential Reserve Tier II.

CLARE 6 – Rezone lands adjoining Rushbrook from unzoned lands to Strategic Residential Reserve Tier II.

CLARE 7 – Rezone lands south of Beechpark from Recreation & Amenities to Community Service Facilities.

CLARE 8 – Rezone lands opposite the McWilliam Park from Strategic Residential Reserve Tier 1 to Agriculture.

CLARE 9 – Rezone lands to south of R331 from Existing Residential to Agriculture.

Proposed Amendment Tier II Clare 1			
Section Heading Map Ref			
Tier II: Self-Sustaining	Claremorris	CS 1	
Growth Towns			

Rezone lands in Drumkeen from unzoned lands to Strategic Residential Reserve Tier II.



ZONING AS PER CE REPORT

PROPOSED MATERIAL AMENDMENT

Proposed Amendment Tier II Clare 2		
Section	Heading	Map Ref
Tier II: Self-Sustaining	Claremorris	CS 1
Growth Towns		

Rezone lands adjoining Cluain Aoibhinn accessed from the Knock Road from Rural Transition Zone to Strategic Residential Reserve Tier II.



ZONING AS PER CE REPORT

PROPOSED MATERIAL AMENDMENT

Proposed Amendment Tier II Clare 3		
Section	Heading	Map Ref
Tier II: Self-Sustaining	Claremorris	CS 1
Growth Towns		

Rezone lands along the N60 from Agriculture to Strategic Residential Reserve Tier II.



ZONING AS PER CE REPORT

PROPOSED MATERIAL AMENDMENT

Proposed Amendment Tier II Clare 4		
Section Heading Map Ref		
Tier II: Self-Sustaining	Claremorris	CS 1
Growth Towns		

Rezone lands north of Clareville from Recreation & Amenities to Strategic Residential Reserve Tier II

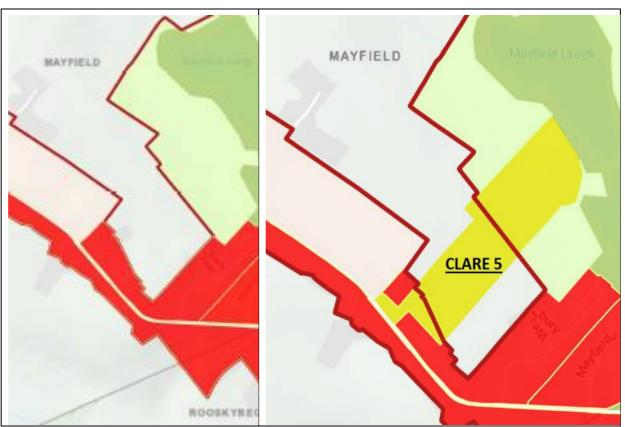


ZONING AS PER CE REPORT

PROPOSED MATERIAL AMENDMENT

Proposed Amendment Tier II Clare 5		
Section	Heading	Map Ref
Tier II: Self-Sustaining	Claremorris	CS 1
Growth Towns		

Rezone lands between Mayfield and Mayfield lake from unzoned lands/existing residential & agriculture to Strategic Residential Reserve Tier II.



ZONING AS PER CE REPORT

PROPOSED MATERIAL AMENDMENT

Proposed Amendment Tier II Clare 6		
Section	Heading	Map Ref
Tier II: Self-Sustaining	Claremorris	CS 1
Growth Towns		

Rezone lands adjoining Rushbrook from unzoned lands to Strategic Residential Reserve Tier II.



ZONING AS PER CE REPORT

PROPOSED MATERIAL AMENDMENT

Proposed Amendment Tier II Clare 7		
Section Heading Map Ref		
Tier II: Self-Sustaining	Claremorris	CS 1
Growth Towns		

Rezone lands south of Beechpark from Recreation & Amenities to Community Service Facilities.



ZONING AS PER CE REPORT

PROPOSED MATERIAL AMENDMENT

Proposed Amendment Tier II Clare 8		
Section	Heading	Map Ref
Tier II: Self-Sustaining Growth Towns	Claremorris	CS 1

Rezone lands opposite the McWilliam Park from Strategic Residential Reserve Tier 1 to Agriculture.



ZONING AS PER CE REPORT

PROPOSED MATERIAL AMENDMENT

Proposed Amendment Tier II Clare 9		
Section	Heading	Map Ref
Tier II: Self-Sustaining	Claremorris	CS 1
Growth Towns		

Rezone lands to south of R331 from Existing Residential to Agriculture.

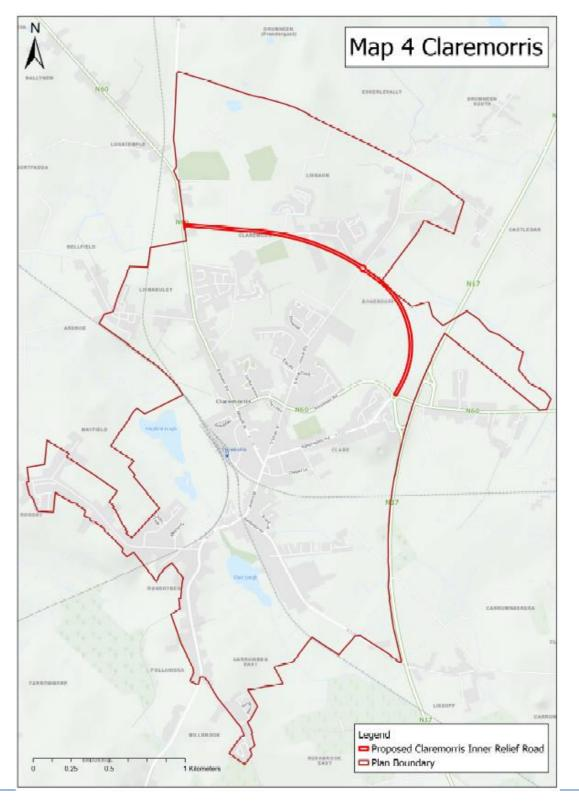


ZONING AS PER CE REPORT

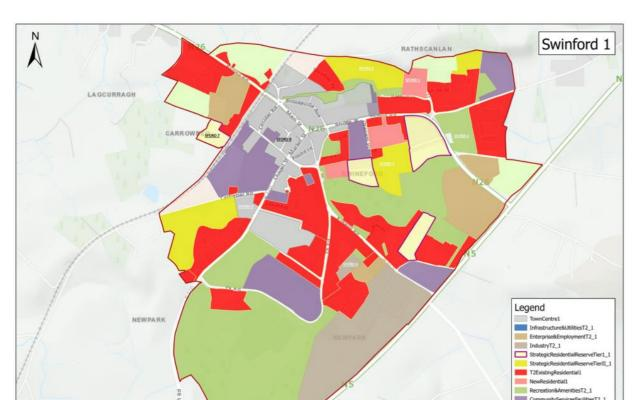
PROPOSED MATERIAL AMENDMENT

Proposed Amendment Tier II Clare 10		
Section	Heading	Map Ref
Tier II: Self-Sustaining	Claremorris	CS 4
Growth Towns		

Insert new map outlining proposed N60 Inner Relief Road as shown below:



RuralTransition1



Tier II: Swinford

0.13

The above Land Use Zoning Map illustrates the proposed zoning changes, they are listed below:

SFORD 1 —lands adjoining Dun na Ri from Recreation & Amenities/Rural Transition Zone & Agriculture to New Residential.

SFORD 2 – Rezone lands east of Meadow Park from Rural Transition Zone / Recreation & Amenities to Strategic Residential Reserve Tier *I*.

SFORD 3 – Rezone lands along the R320 (Adjacent Tesco) from Existing Residential to Town Centre east of Meadow Park from Rural Transition Zone / Recreation & Amenities to Strategic Residential Reserve Tier I.

SFORD 4 – Rezone lands sited between the N5 and Rathdubh from Strategic Residential Reserve Tier I to Recreation & Amenities.

SFORD 5 – Rezone lands to the east of the hospital from Strategic Residential Reserve Tier I to Strategic Residential Reserve Tier II.

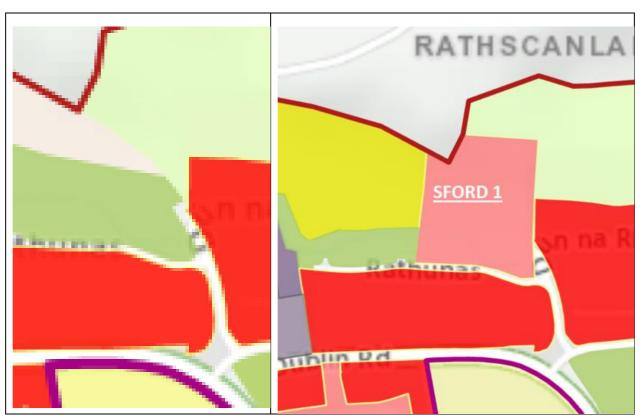
SFORD 6 – Rezone lands to the north-east of New Park Industrial Estate from Strategic Residential Reserve Tier I to Industry.

SFORD 7 – Rezone lands to the west of Carrowbeg & south of Baxter from Enterprise & Employment to Strategic Residential Reserve Tier I.

SFORD 8 – Rezone lands along Station Road from Community Services Facilities to Town Centre.

Proposed Amendment Tier II SFORD 1		
Section	Heading	Map Ref
Tier II: Self-Sustaining Growth Towns	Swinford	SD 1

Rezone lands adjoining Dun na Ri from Recreation & Amenities/Rural Transition Zone & Agriculture to New Residential.



ZONING AS PER CE REPORT

PROPOSED MATERIAL AMENDMENT

Proposed Amendment Tier II SFORD 2		
Section	Heading	Map Ref
Tier II: Self-Sustaining Growth Towns	Swinford	SD 1

Rezone lands east of Meadow Park from Rural Transition Zone / Recreation & Amenities to Strategic Residential Reserve Tier I.



ZONING AS PER CE REPORT

PROPOSED MATERIAL AMENDMENT

Proposed Amendment Tier II SFORD 3		
Section	Heading	Map Ref
Tier II: Self-Sustaining	Swinford	SD 1
Growth Towns		

Rezone lands along the R320 (Adjacent Tesco) from Existing Residential to Town Centre east of Meadow Park from Rural Transition Zone / Recreation & Amenities to Strategic Residential Reserve Tier I.



ZONING AS PER CE REPORT

PROPOSED MATERIAL AMENDMENT

Proposed Amendment Tier II SFORD 4		
Section	Heading	Map Ref
Tier II: Self-Sustaining Growth Towns	Swinford	SD 1

Rezone lands sited between the N5 and Rathdubh from Strategic Residential Reserve Tier I to Recreation & Amenities.

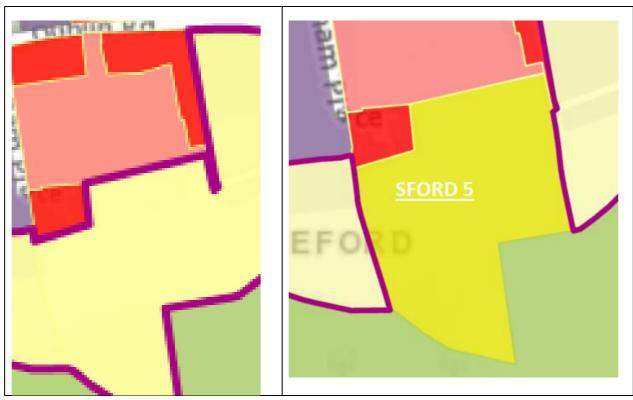


ZONING AS PER CE REPORT

PROPOSED MATERIAL AMENDMENT

Proposed Amendment Tier II SFORD 5		
Section	Heading	Map Ref
Tier II: Self-Sustaining	Swinford	SD 1
Growth Towns		

Rezone lands to the east of the hospital from Strategic Residential Reserve Tier I to Strategic Residential Reserve Tier II.



ZONING AS PER CE REPORT

PROPOSED MATERIAL AMENDMENT

Proposed Amendment Tier II SFORD 6		
Section	Heading	Map Ref
Tier II: Self-Sustaining Growth Towns	Swinford	SD 1

Rezone lands to the north-east of New Park Industrial Estate from Strategic Residential Reserve Tier I to Industry.



ZONING AS PER CE REPORT

PROPOSED MATERIAL AMENDMENT

Proposed Amendment Tier II SFORD 7		
Section	Heading	Map Ref
Tier II: Self-Sustaining Growth Towns	Swinford	SD 1

Rezone lands to the west of Carrowbeg & south of Baxter from Enterprise & Employment to Strategic Residential Reserve Tier I.



ZONING AS PER CE REPORT

PROPOSED MATERIAL AMENDMENT

Proposed Amendment Tier II SFORD 8		
Section	Heading	Map Ref
Tier II: Self-Sustaining Growth Towns	Swinford	SD 1

Rezone lands along Station Road from Community Services Facilities to Town Centre.



ZONING AS PER CE REPORT

PROPOSED MATERIAL AMENDMENT

Proposed Amendment Tier II SFORD 9		
Section	Heading	Map Ref
Tier II: Self-Sustaining Growth Towns	Swinford	SD 1

Create an additional Opportunity Site labelled G adjoining the primary school on Station Road as illustrated below:

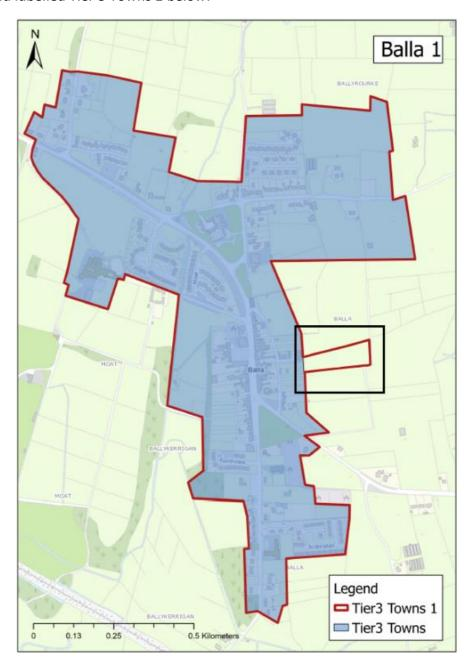


Material Alterations: Draft Plan, Vol.3: Book of Maps
TIER III Self- Sustaining Towns

Tier III: Balla

Proposed Amendment Tier III Balla 2			
Section Heading Map Ref			
Tier III: Self-Sustaining	Balla	BA 1	
Towns			

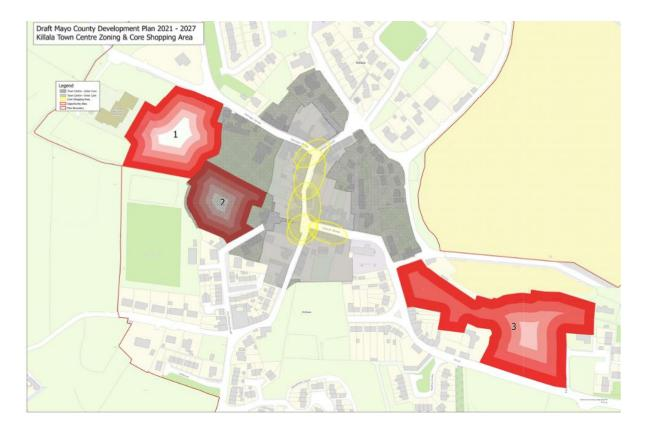
Extend settlement boundary of Balla to include outlined lands as illustrated by the black outlined and labelled Tier 3 Towns 1 below:



Tier III: Killala

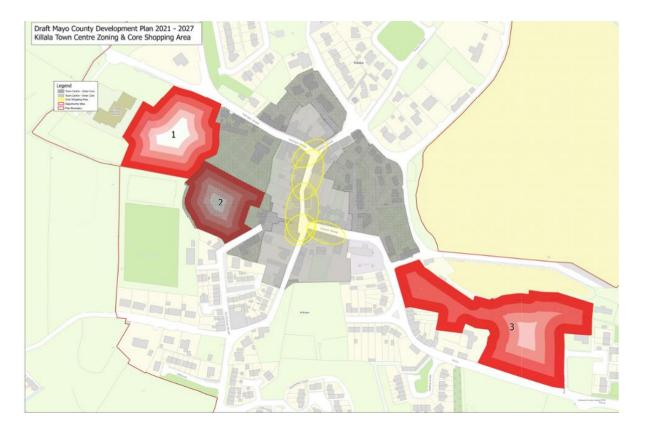
Proposed Amendment Tier III Killala 1			
Section Heading Map Ref			
Tier III: Self-Sustaining	Killala	KA 2	
Towns			

Remove Opportunity Site 1 from Map KA2 as shown below:



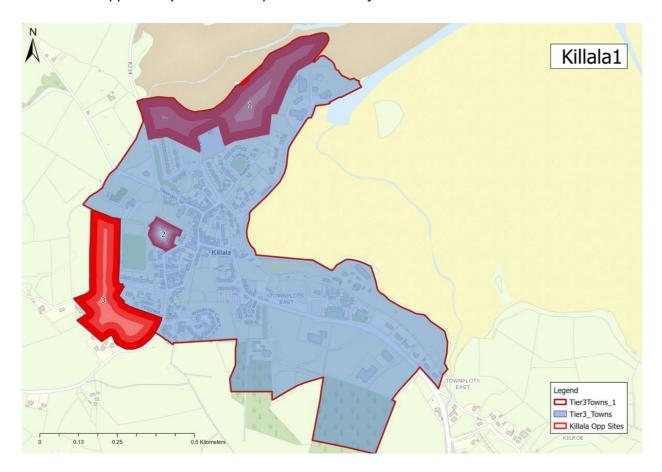
Proposed Amendment Tier III Killala 2		
Section Heading Map Ref		
Tier III: Self-Sustaining	Killala	KA 2
Towns		

Remove Opportunity Site 3 from Map KA2 as shown below:



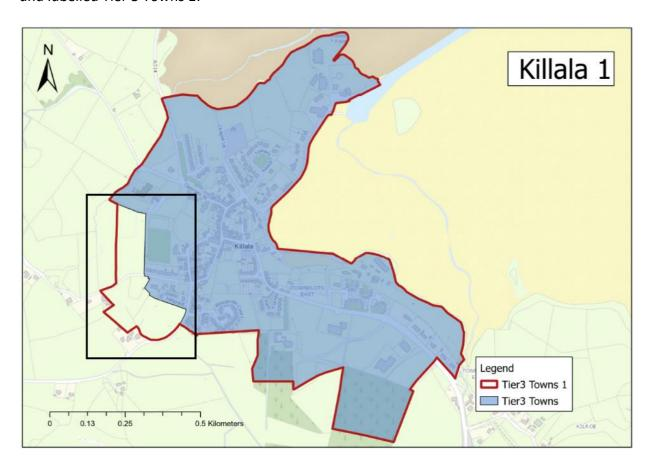
Proposed Amendment Tier III Killala 3			
Section Heading Map Ref			
Tier III: Self-Sustaining	Killala	KA 2	
Towns			

Create new Opportunity Site 1 on Map KA2 to north of settlement as shown below:



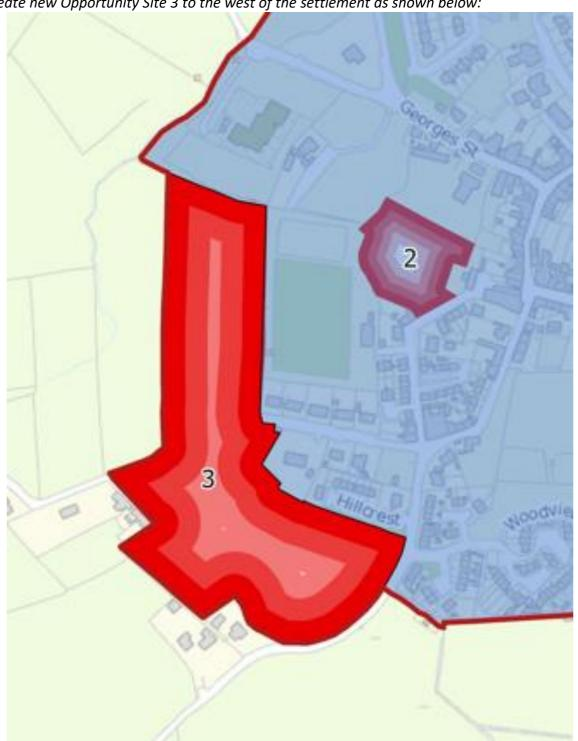
Proposed Amendment Tier III Killala 4			
Section Heading Map Ref			
Tier III: Self-Sustaining	Killala	KA 1	
Towns			

Extend boundary to the south-west of the settlement as outlined within the black box below and labelled Tier 3 Towns 1:



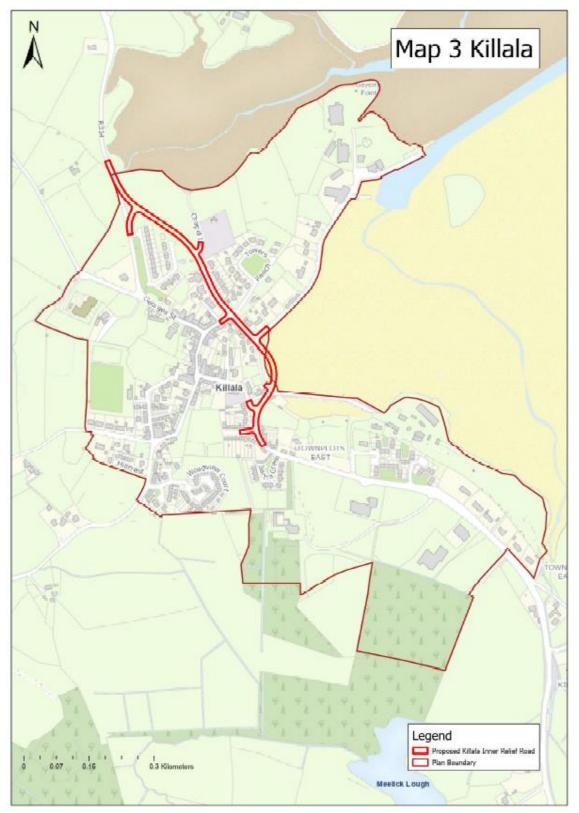
Proposed Amendment Tier III Killala 5			
Section Heading Map Ref			
Tier III: Self-Sustaining	Killala	KA 1	
Towns			

Create new Opportunity Site 3 to the west of the settlement as shown below:



Section	Heading	Map Ref
Tier III: Self-Sustaining	Killala	KA 3
Towns		

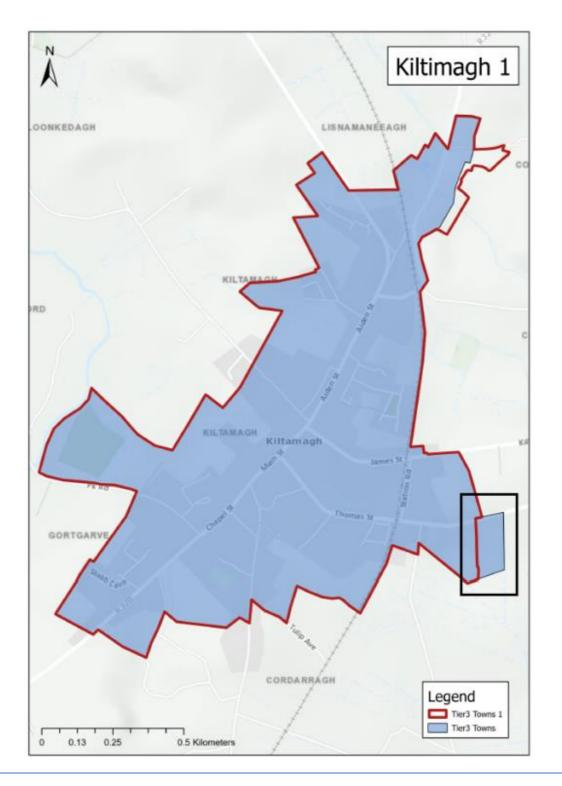
Insert new map showing the Killala Inner Relief Road as shown below:



Tier III: Kiltimagh

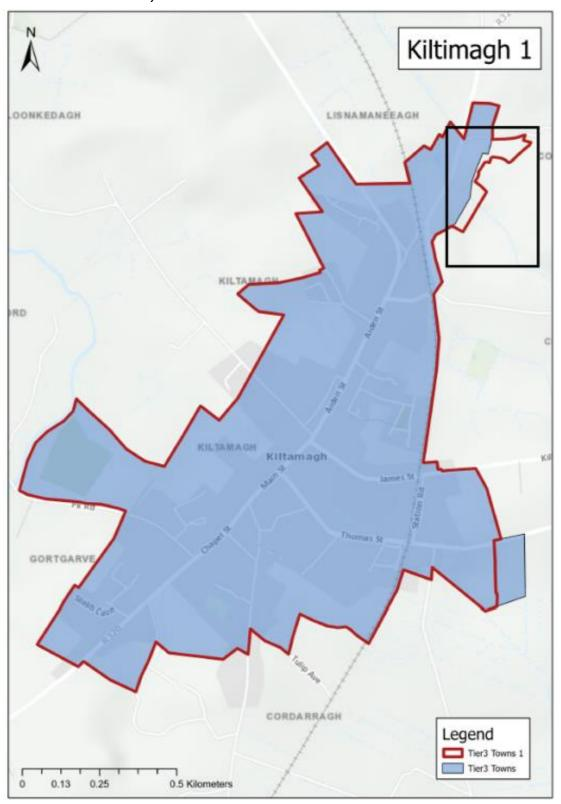
Proposed Amendment Tier III Kilti 1		
Section Heading Map Ref		
Tier III: Self-Sustaining	Kiltimagh	KH 1
Towns		

Remove lands to the South-East from Settlement Boundary as illustrated below:



Proposed Amendment Tier III Kilti 2			
Section Heading Map Ref			
Tier III: Self-Sustaining	Kiltimagh	KH 1	
Towns			

Extend Settlement Boundary to the North-East as illustrated below:



Proposed Amendment Tier III Kilti 3		
Section Heading Map Ref		
Tier III: Self-Sustaining Towns	Kiltimagh	KH 3

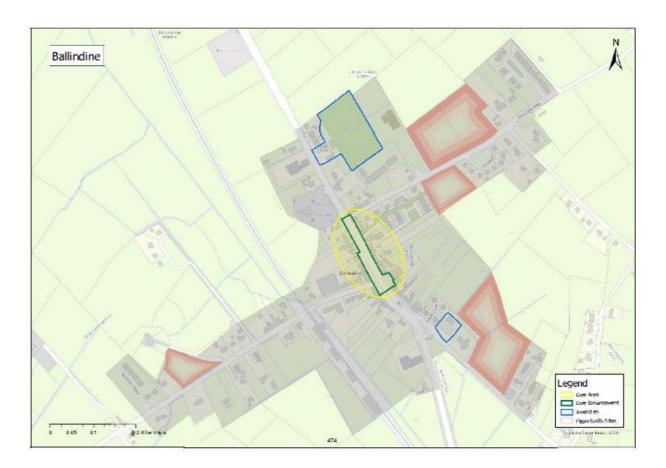
Insert new map showing the proposed Kiltimagh Strategic Links as shown below:



 Material Alterations: Draft Plan, Vol.3: Book of Maps
TIER IV Rural Settlements

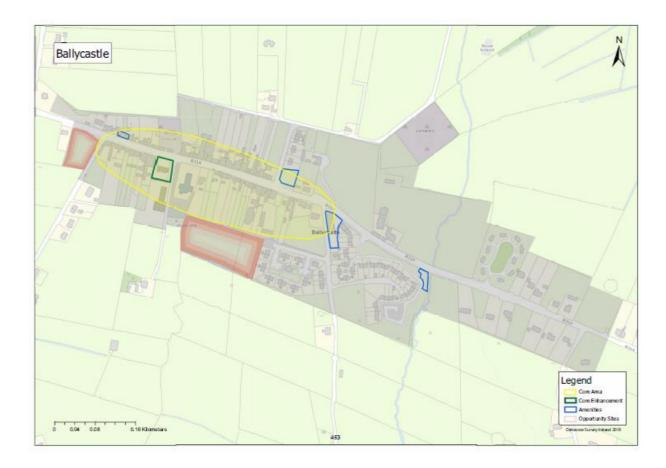
Tier IV: Ballindine

Proposed Amendment Tier IV BDINE 1		
Section Heading Map Ref		
Tier IV: Rural Settlements	Ballindine	Ballindine Map 2



Tier IV: Ballycastle

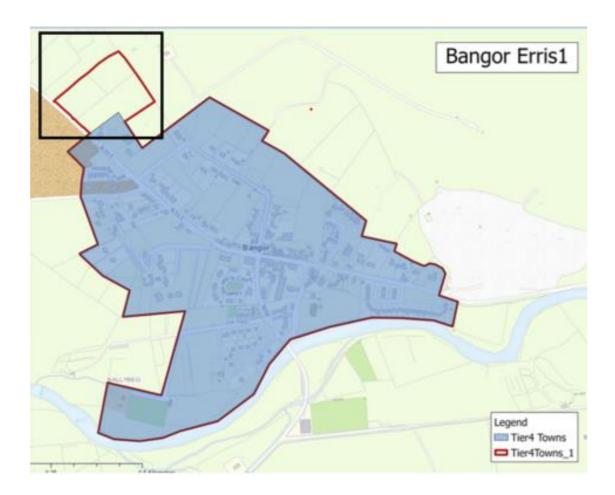
Proposed Amendment Tier IV BCAS 1		
Section	Heading	Map Ref
Tier IV: Rural Settlements	Ballycastle	Ballycastle Map 2



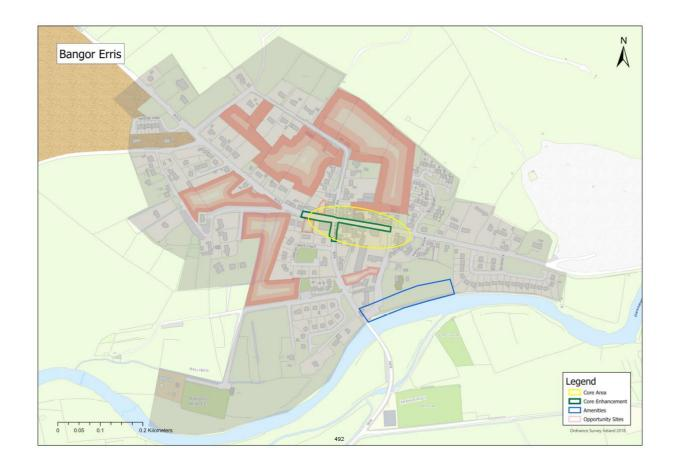
Tier IV: Bangor Erris

Proposed Amendment Tier IV BER 1		
Section	Heading	Map Ref
Tier IV: Rural Settlements	Bangor Erris	Bangor Erris

Add lands to the North-West of the Settlement Boundary as illustrated below:



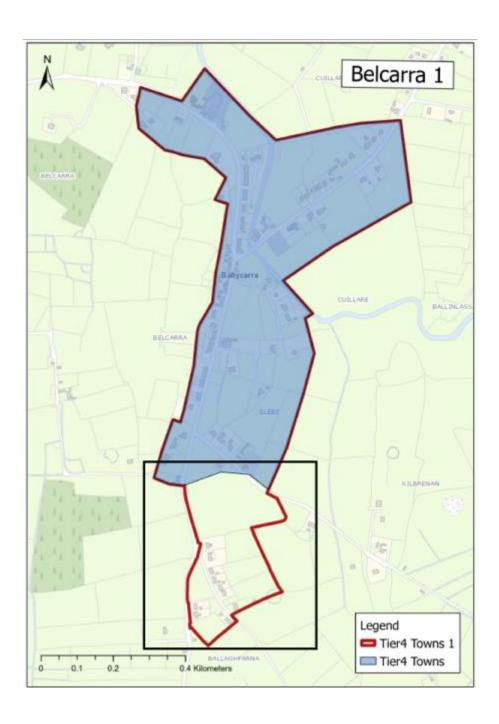
Proposed Amendment Tier IV BER 2		
Section	Heading	Map Ref
Tier IV: Rural Settlements	Bangor Erris	Bangor Erris 2



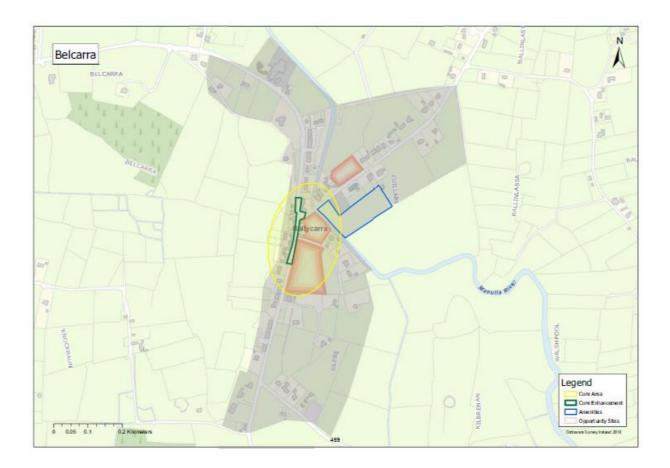
Tier IV: Belcarra

Proposed Amendment Tier IV BEL 1			
Section Heading Map Ref			
Tier IV: Rural Settlements	Belcarra	Belcarra	

Extend settlement boundary of Belcarra to include outlined lands as illustrated by the black outlined and labelled Tier 4 Towns 1 below:

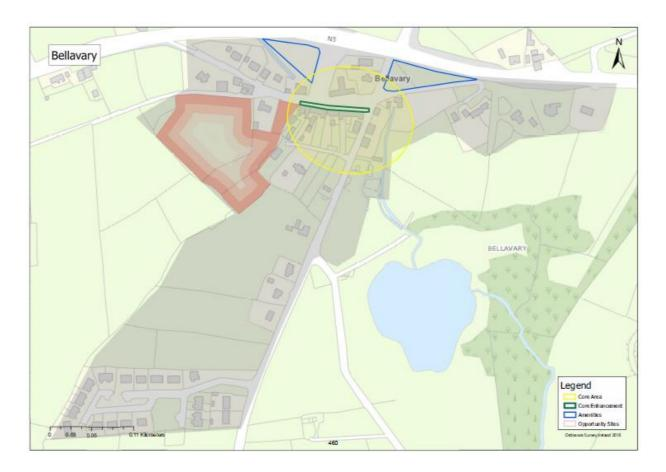


Proposed Amendment Tier IV BEL 2		
Section	Heading	Map Ref
Tier IV: Rural Settlements	Belcarra	Belcarra Map 2



Tier IV: Bellyvary

Proposed Amendment Tier IV BEL 1		
Section Heading Map Ref		
Tier IV: Rural Settlements	Bellyvary	Bellyvary Map 2



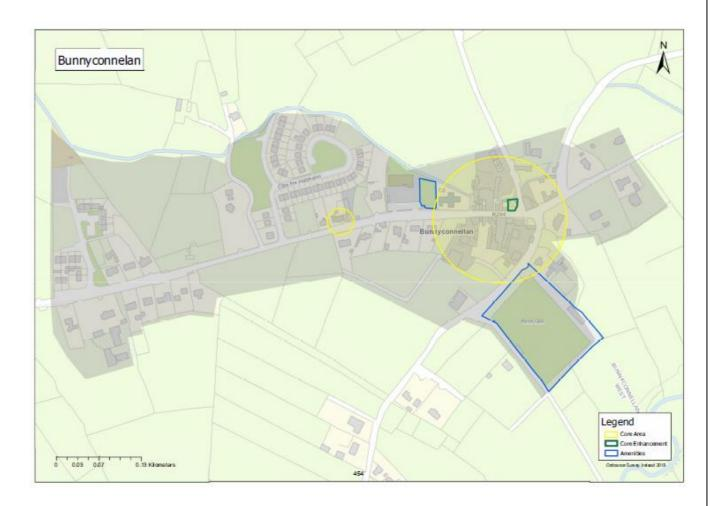
Tier IV: Bohola

Proposed Amendment Tier IV BOH 1			
Section Heading Map Ref			
Tier IV: Rural Settlements	Bohola	Bohola Map 2	



Tier IV: Bunnyconnellan

Proposed Amendment Tier IV BOH 1		
Section Heading Map Ref		
Tier IV: Rural Settlements	Bunnyconnellan	Bunnyconnellan Map 2



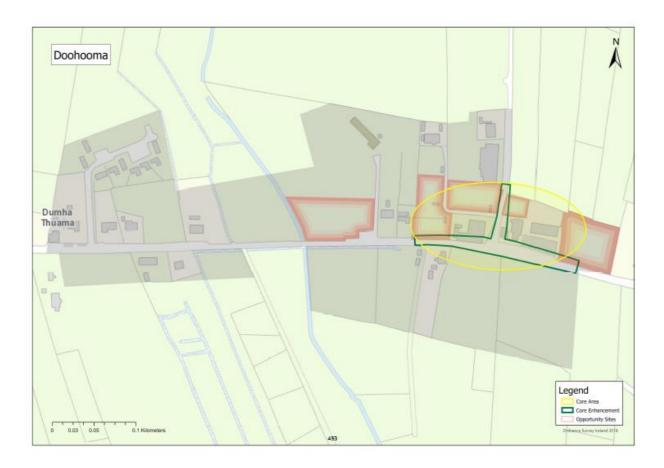
Tier IV: Cong

Proposed Amendment Tier IV CONG 1		
Section Heading Map Ref		
Tier IV: Rural Settlements	Cong	Cong Map 2



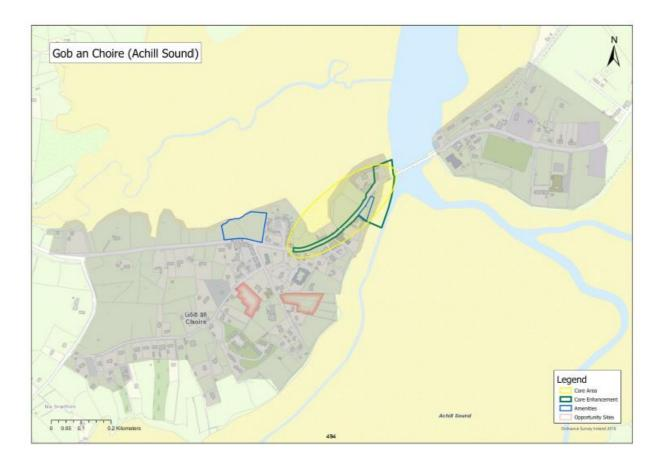
Tier IV: Doohoma

Proposed Amendment Tier IV DOO 1		
Section	Heading	Map Ref
Tier IV: Rural Settlements	Doohoma	Doohoma Map 2



Tier IV: Gob an Choire (Achill Sound)

Proposed Amendment Tier IV ASO 1		
Section	Heading	Map Ref
Tier IV: Rural Settlements	Gob an Choire (Achill	Achill Sound Map 2
	Sound)	



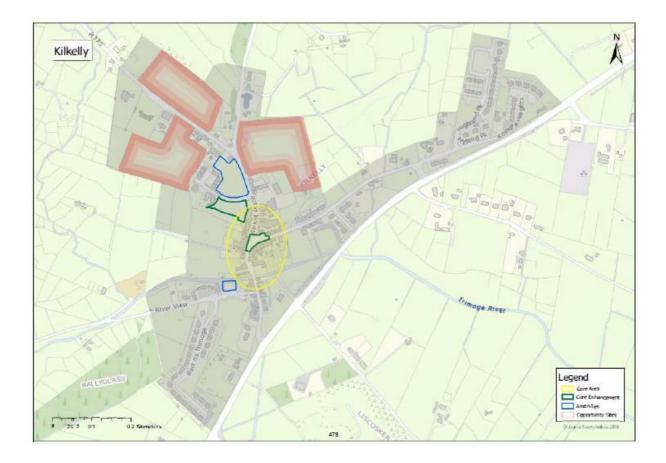
Tier IV: Irishtown

Proposed Amendment Tier IV IRT 1		
Section	Heading	Map Ref
Tier IV: Rural Settlements	Irishtown	Irishtown Map 2



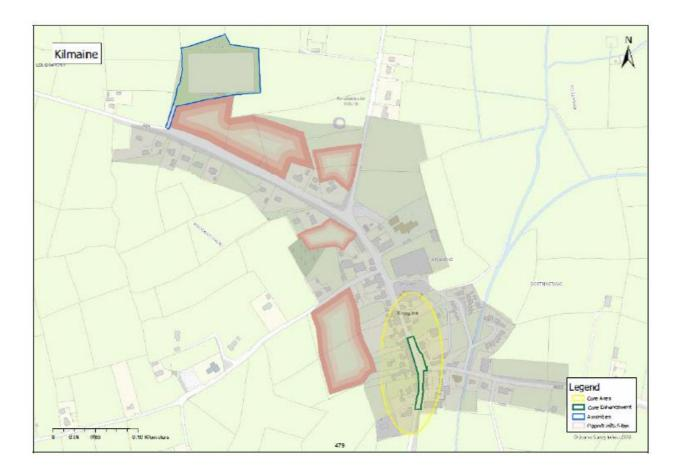
Tier IV: Kilkelly

Proposed Amendment Tier IV KKE 1			
Section Heading Map Ref			
Tier IV: Rural Settlements	Kilkelly	Kilkelly Map 2	



Tier IV: Kilmaine

Proposed Amendment Tier IV KILM 1			
Section Heading Map Ref			
Tier IV: Rural Settlements	Kilmaine	Kilmaine Map 2	



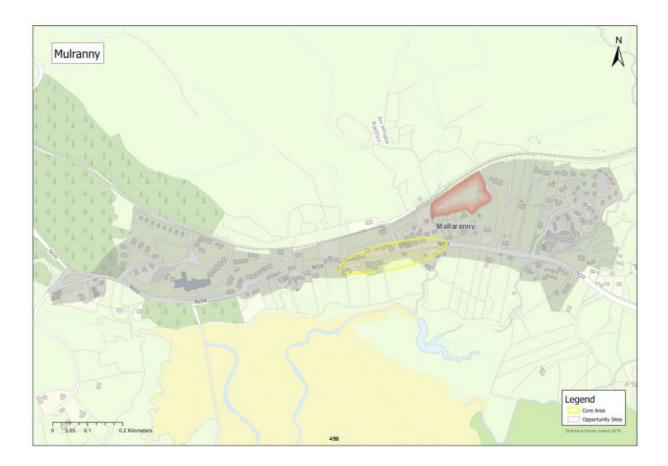
Tier IV: Lahardane

Proposed Amendment Tier IV LAH 1			
Section Heading Map Ref			
Tier IV: Rural Settlements	Lahardane	Lahardane Map 2	



Tier IV: Mulranny

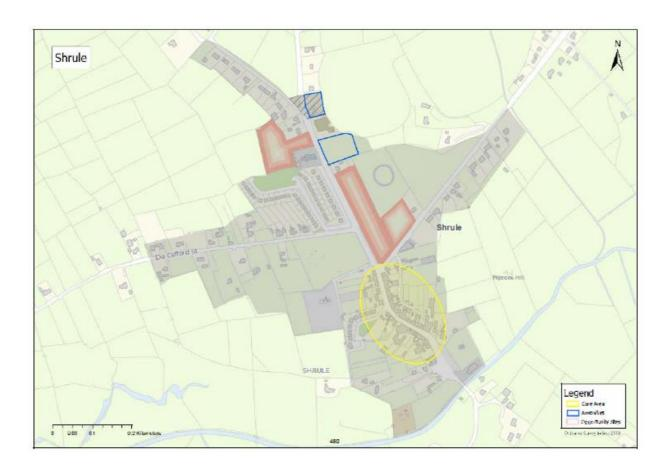
Proposed Amendment Tier IV MUL 1			
Section Heading Map Ref			
Tier IV: Rural Settlements	Mulranny	Mulranny Map 2	



Tier IV: Shrule

Proposed Amendment Tier IV SHR 1			
Section Heading Map Ref			
Tier IV: Rural Settlements	Shrule	Shrule Map 2	

Revise map to illustrate Core Area, Core Enhancements, Amenities, Boundary Extension (shown in hatching) & Opportunity Sites as shown below:



Tier IV: Turlough

Proposed Amendment Tier IV TUR 1			
Section Heading Map Ref			
Tier IV: Rural Settlements	Turlough	Turlough Map 2	



 Material Alterations: Draft Plan, Vol.3: Book of Maps
Tier V: Rural Countryside
63

Tier V: Aghagower

Proposed Amendment Tier V AGH 1			
Section Heading Map Ref			
Tier V: Rural Countryside	Aghagower	Aghagower Map 2	

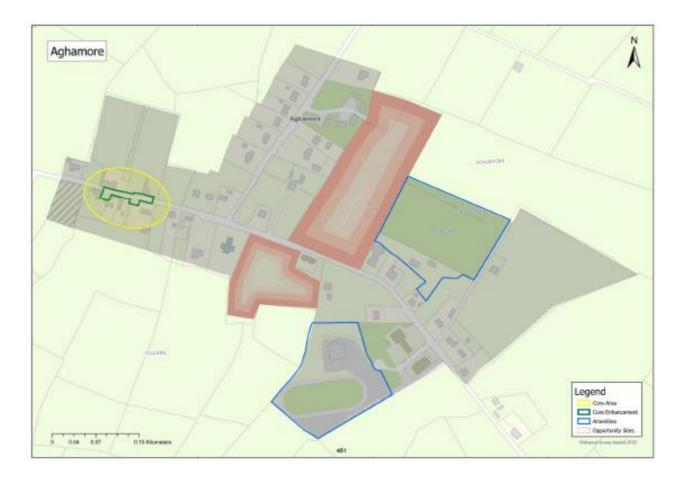
Revise map to illustrate Core Area, Core Enhancements, Boundary Extension (shown in hatching) & Opportunity Sites as shown below:



Tier V: Aghamore

Proposed Amendment Tier V AGM 1			
Section Heading Map Ref			
Tier V: Rural Countryside	Aghamore	Aghamore Map 2	

Revise map to illustrate Core Area, Core Enhancements, Boundary Extension (shown in hatching), Amenities & Opportunity Sites as shown below:



Tier V: Attymass

Proposed Amendment Tier V ATT 1			
Section Heading Map Ref			
Tier V: Rural Countryside	Attymass	Attymass Map 2	

Revise map to illustrate Boundary Extension(Hatched below), Core Area, Core Enhancements, Amenities & Opportunity Sites as shown below:



Tier V: An Geata More (Binghamstown)

Proposed Amendment Tier V BIN 1			
Section Heading Map Ref			
Tier V: Rural Countryside	Binghamstown	Binghamstown Map 2	



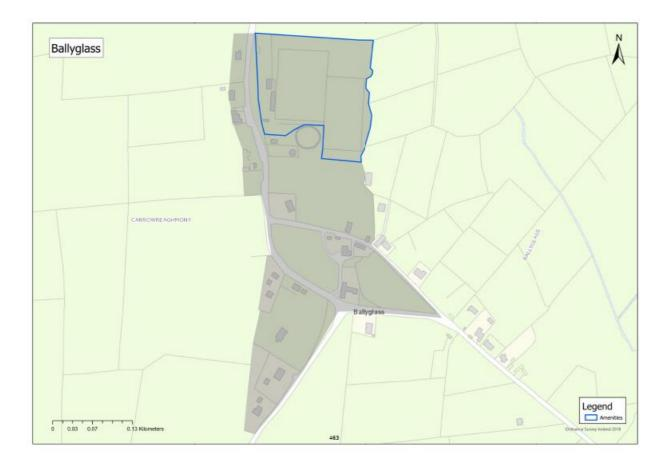
Tier V: Ballycroy

Proposed Amendment Tier V Bally 1			
Section Heading Map Ref			
Tier V: Rural Countryside	Ballycroy	Ballycroy Map 2	



Tier V: Ballyglass

Proposed Amendment Tier V BGL 1		
Section	Heading	Map Ref
Tier V: Rural Countryside	Ballyglass	Ballyglass Map 2



Tier V: Ballyheane

Proposed Amendment Tier V BHE 1		
Section	Heading	Map Ref
Tier V: Rural Countryside	Ballyheane	Ballyheane Map 2

Revise map to illustrate Core Area, Core Enhancements, Amenities & Boundary Extensions (shown in hatching) as shown below:



Tier V: Bekan

Proposed Amendment Tier V BEK 1			
Section Heading Map Ref			
Tier V: Rural Countryside	Bekan	Bekan Map 2	



Tier V: Breaffy

Proposed Amendment Tier V BRE 1			
Section Heading Map Ref			
Tier V: Rural Countryside	Breaffy	Breaffy Map 2	



Tier V: Brickens

Proposed Amendment Tier V BRI 1		
Section Heading Map Ref		
Tier V: Rural Countryside	Brickens	Brickens Map 2



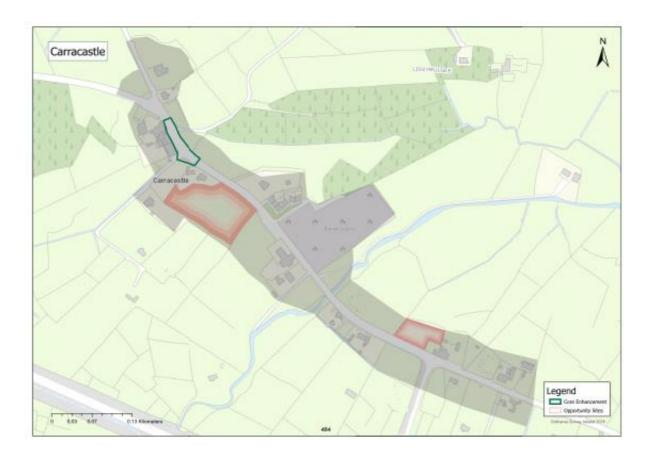
Tier V: Carnacon

Proposed Amendment Tier V CAR 1		
Section Heading Map Ref		
Tier V: Rural Countryside	Brickens	Brickens Map 2



Tier V: Carracastle

Proposed Amendment Tier V CLE 1		
Section Heading Map Ref		
Tier V: Rural Countryside	Carracastle	Carracastle Map 2



Tier V: Carrowteige

Proposed Amendment Tier V CGE 1		
Section Heading Map Ref		
Tier V: Rural Countryside	Carrowteige	Carrowteige Map 2



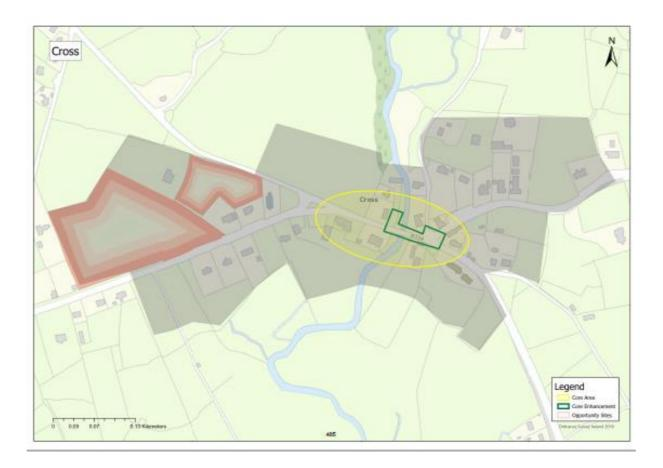
Tier V: Corclough

Proposed Amendment Tier V CGH 1			
Section Heading Map Ref			
Tier V: Rural Countryside	Corclough	Corclough Map 2	



Tier V: Cross

Proposed Amendment Tier V CRS 1		
Section	Heading	Map Ref
Tier V: Rural Countryside	Cross	Cross Map 2



Tier V: Crossboyne

Proposed Amendment Tier V CBE 1		
Section Heading Map Ref		
Tier V: Rural Countryside	Crossboyne	Crossboyne Map 2

Revise map to illustrate, Core Enhancement and boundary extension to south.



Tier V: Dugort

Proposed Amendment Tier V DUG 1			
Section Heading Map Ref			
Tier V: Rural Countryside	Dugort	Dugort Map 2	



Tier V: Eachleim (Aghleam)

Proposed Amendment Tier V EAC 1		
Section	Heading	Map Ref
Tier V: Rural Countryside	Aghleam	Aghleam Map 2



Tier V: Gaoth Saile (Geesala)

Proposed Amendment Tier V GEE 1		
Section	Heading	Map Ref
Tier V: Rural Countryside	Geesala	Geesala Map 2



Tier V: Glenamoy

Proposed Amendment Tier V GLEN 1		
Section Heading Map Ref		
Tier V: Rural Countryside	Glenamoy	Glenamoy Map 2

Revise map to illustrate Core Enhancements & Opportunity Site as shown below:



Tier V: Glenhest/Cloondaff

Proposed Amendment Tier V GST 1		
Section Heading Map Ref		
Tier V: Rural Countryside	Glenhest	Glenhest Map 2

Revise map to illustrate Core Area & Core Enhancement.as shown below:



Tier V: Glenisland

Proposed Amendment Tier V GIL 1		
Section Heading Map Ref		
Tier V: Rural Countryside	Glenisland	Glenisland Map 2

Revise map to illustrate Core Area, Core Enhancements, Boundary Extension (shown in hatching) & Opportunity Site as shown below:



Tier V: Hollymount

Proposed Amendment Tier V HOL 1		
Section	Heading	Map Ref
Tier V: Rural Countryside	Hollymount	Hollymount Map 2

Revise map to illustrate Core Area, Core Enhancements, Boundary Extension (shown in hatching) & Opportunity Site as shown below:



Tier V: Islandeady

Proposed Amendment Tier V IDY 1		
Section Heading Map Ref		
Tier V: Rural Countryside	Islandeady	Islandeady Map 2

Revise map to illustrate Core Area, Amenities & Opportunity Sites as shown below:



Tier V: Inver

Proposed Amendment Tier V INV 1		
Section Heading Map Ref		
Tier V: Rural Countryside	Inver	Inver Map 2



Tier V: Kilmovee

Proposed Amendment Tier V KVE 1		
Section Heading Map Ref		
Tier V: Rural Countryside	Kilmovee	Kilmovee Map 2

Revise map to illustrate Core Area& Amenities as shown below:



Tier V: Knockmore

Proposed Amendment Tier V KNO 1		
Section Heading Map Ref		
Tier V: Rural Countryside	Knockmore	Knockmore Map 2



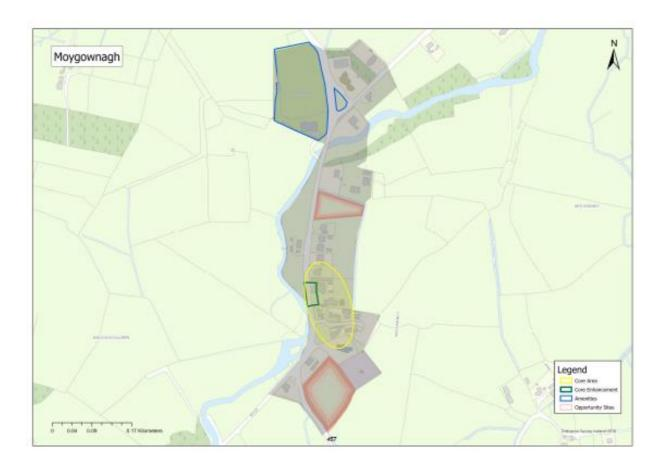
Tier V: Mayo Abbey

Proposed Amendment Tier V MAB 1			
Section Heading Map Ref			
Tier V: Rural Countryside	Mayo Abbey	Mayo Abbey Map 2	



Tier V: Moygownagh

Proposed Amendment Tier V MOY 1		
Section Heading Map Ref		
Tier V: Rural Countryside	Moygownagh	Moygownagh Map 2



Tier V: Moyne (Kilmeena)

Proposed Amendment Tier V KME 1		
Section	Heading	Map Ref
Tier V: Rural Countryside	Moyne (Kilmeena)	Moyne (Kilmeena) Map 2



Tier V: Parke

Proposed Amendment Tier V PAR 1		
Section	Heading	Map Ref
Tier V: Rural Countryside	Parke	Parke Map 2



Tier V: Partry

Proposed Amendment Tier V PTY 1		
Section	Heading	Map Ref
Tier V: Rural Countryside	Partry	Partry Map 2

Revise map to illustrate Core Area, Core Enhancements, Boundary Extension (in hatching) & Opportunity Site as shown below:



Tier V: Pollathomish

Proposed Amendment Tier V POL 1		
Section	Heading	Map Ref
Tier V: Rural Countryside	Pollathomish	Pollathomish Map 2

Revise map to illustrate Core Area, Core Enhancements, Boundary Extension (shown in hatching), Amenities & Opportunity Sites as shown below:



Tier V: Roundfort

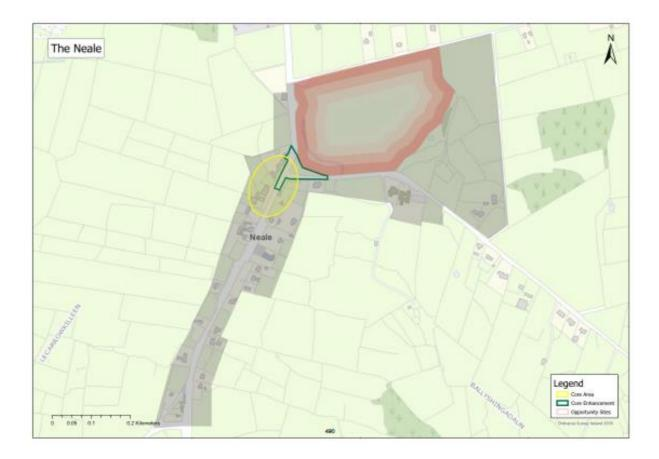
Proposed Amendment Tier V RFT 1		
Section	Heading	Map Ref
Tier V: Rural Countryside	Roundfort	Roundfort Map 2

Revise map to illustrate Core Area, Core Enhancements, Boundary Extensions (shown in hatching), Amenities & Opportunity Sites as shown below:



Tier V: The Neale

Proposed Amendment Tier V NLE 1		
Section	Heading	Map Ref
Tier V: Rural Countryside	The Neale	The Neale Map 2



Tier V: Tourmakeady

Proposed Amendment Tier V TOU 1		
Section	Heading	Map Ref
Tier V: Rural Countryside	Tourmakeady	Tourmakeady Map 2



NOTE:

The above document is available to view/download from the Council's Consultation Portal <u>consult.mayo.ie</u>, all other Material Amendment and Environment Assessments (SEA, AA, SFRA) documents are also available to view/download from <u>consult.mayo.ie</u>.