NEWPORT REGENERATION PROJECT NO. 3 Proposed New Enterprise Centre at

Main Street and Barrack Hill, Newport Co Mayo

SCHEDULE OF PART 8 DOCUMENTATION

No.		Doc reference no.	
	Public Notices		
	Part 8 Site and Newspaper notice		
	Architects Design Drawings;		
	SITE LOCATION MAP	PT8-001	
	EXISTING SITE SURVEY	PT8-005	
	EXISTING GA DRAWINGS AND SITE LAYOUT PLAN	PT8-010	
	 PROPOSED GA DRAWINGS AND SITE LAYOUT PLAN 	PT8-020	
	PROPOSED SITE LAYOUT PLAN	PT8-025	
	EXISTING AND PROPOSED STREET ELEVATION	PT8-030	
	Design Reports		
	Environmental Impact Assessment Screening Report		
	Appropriate Assessment and Determination	P7589	







An Roinn Forbartha Tuaithe agus Pobail Department of Rural and Community Development



2040



An Ciste um Athghiniúint agus Forbairt Tuaithe Rural Regeneration and

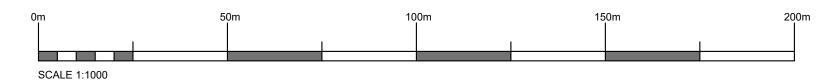


SCALE 1:1000 @ A3 EXTRACT FROM OS MAP No.1901-B ITM CENTRE POINT CO-ORDS: X-498350 Y-794035

SITE LOCATION LEGEND OUTLINE OF SITE SUBJECT TO PLANNING APPLICATION EXTENT OF LANDS IN APPLICANTS OWNERSHIP SITE AREA 352.6m² SITE NOTICE LOCATION

© ORDNANCE SURVEY IRELAND. ALL RIGHTS RESERVED. LICENCE NUMBER NMA 2021 / MAYO COUNTY COUNCIL.

Rev. No. Date:



St	tatus Key			
SHAR	ED / FOR INFORMATION			
S0				
PUBLI	PUBLISHED			
A1 A2	PT8 / FSC/ DAC CONSTRUCTION			

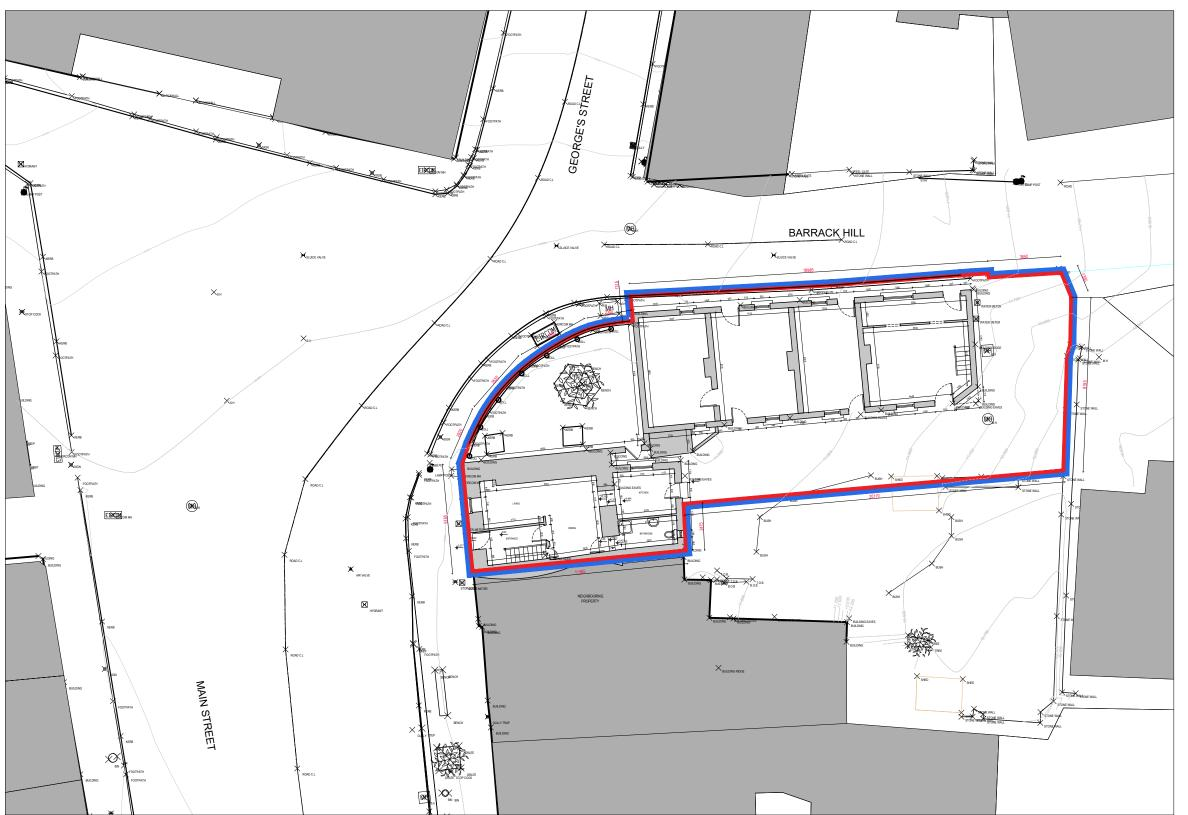
	Comment	_
	Continent	_
		2 A
		
		—
֡	rchitects Department, The Mall, Castlebar, Co. Mayo 094 9047695	Ola is Mui

Architects Department MAYO COUNTY COUNCIL



roject No:	Project Ti						Dwg Type	Status:
F209	NEWI	POR ⁻	ΓENT	ERPI	RISE CEN	TRE	PT8	A1
rawing Title:						Drawing No.	Revision:	
	SITE LOCATION MAP			PT8-001	/			
							Scale:	First Issue:
rawn By:	PM	Proj No	- Orig - C	at - Lvl -	Type - Role - No	Status		
hecked By:	NA	A-123	- MCC -	-	ĐesignA -	- Design	1:1000	08/11/2021





Copyright - This drawing is protected by copyright and is the property of Mayo County Council. It may not be used, reproduced or disclosed to anyone without the prior written approval of Mayo County Council.

 All drawings are to be read in conjunction with other consultant's

drawings

- All dimensions, unless otherwise stated, are given in millimetres as must be confirmed and checked by the Contractor on site.
- Levels are generally given in metres from a specified datum. All L. must be confirmed and checked by the Contractor on site.
- Any discrepancies on this drawing are to be brought to the attentio
 Mayo County Council Architects immediately.
- Mayo County Council Architects immediately.
 Do not scale this drawing. Written dimensions only to be

Includes Ordnance Survey Ireland data reproduced under OS licence number:

NMA 2021 / MAYO COUNTY COUNCIL

Unauthorised reproduction infringes Ordnance Survey Ireland and Government
of Ireland copyright Ordnance Survey Ireland 2021





An Roinn Forbartha Tuaithe agus Pobail Department of Rural and Community Development

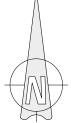


Rialtas na hÉireann Governmen

Tionscadal Éirean Project Ireland de 2040



An Ciste um Athghiniúint agus Forbairt Tuaithe Rural Regeneration and Development Fund



EXISTING SITE SURVEY

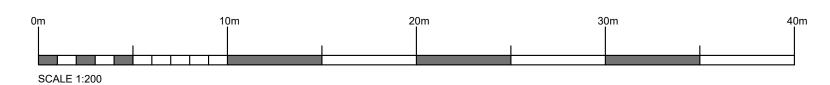
SITE LOCATION LEGEND

OUTLINE OF SITE SUBJECT TO PLANNING APPLICATION

EXTENT OF LANDS IN APPLICANTS OWNERSHIP

SITE AREA

352.6m²



St	atus Key	
SHARE	D / FOR INFORMATION	R
S0	WORK IN PROGRESS	
S1	COORDINATION	_
S2	INFORMATION	
S3	REVIEW / COMMENT	
S4	CONST APPROVAL	_
D1	COSTING	
D2	TENDER	
D3	CONTRACTOR DESIGN	_
PUBLI:	SHED	_
Δ1	PTR / ESC/ DAC	_
A1 A2	CONSTRUCTION	
AB	AS-RI III T	_
~~	AD-DOIL I	

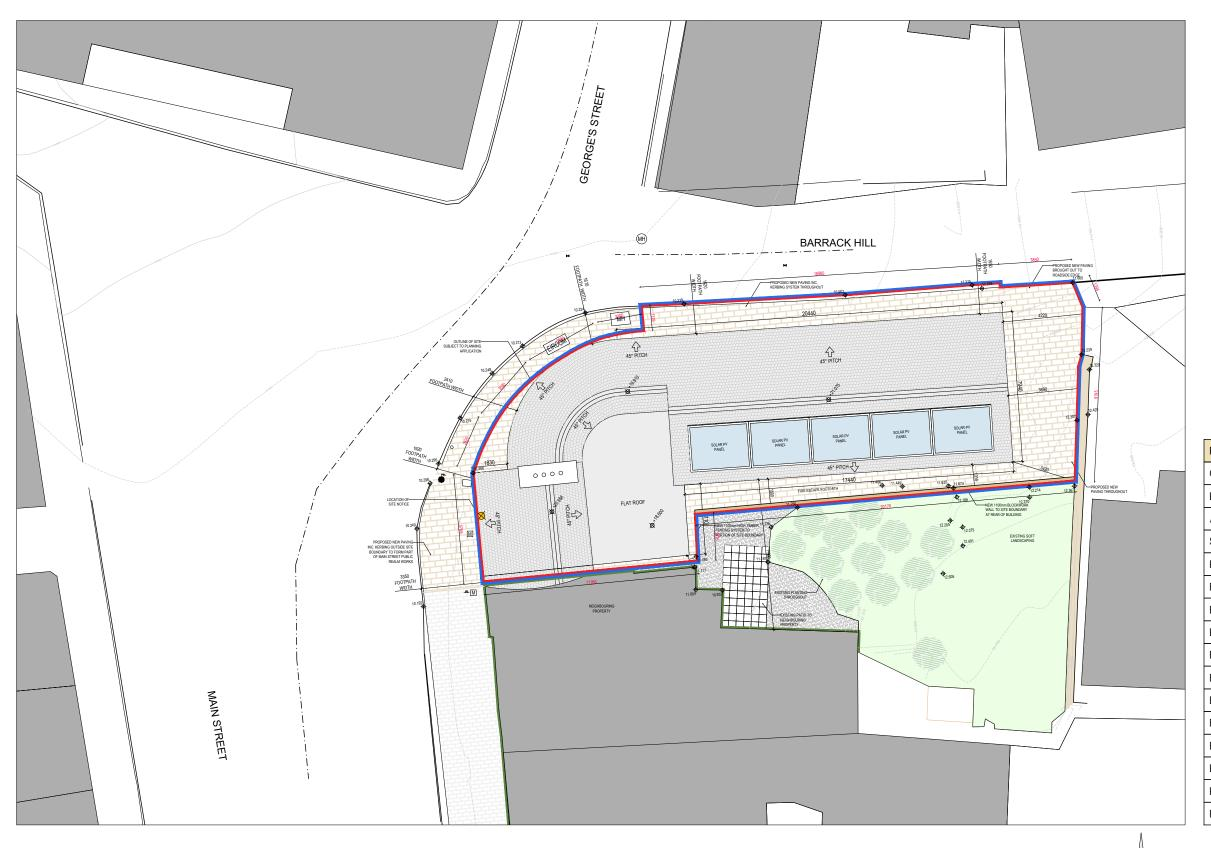


ARCHITECTS DEPARTMENT
MAYO COUNTY COUNCIL



Project No:	Project T	itle:	Dwg Type	Status:
F209	NEW	PORT ENTERPRISE CENTRE	PT8	A1
Drawing Title:	E\//0-	FILLO OLTE OLIBIATIV	Drawing No.	Revision:
	EXIS	TING SITE SURVEY	PT8-005	/
			Scale:	First Issue:
Drawn By:	PM	Proj No - Orig - Cat - Lvl - Type - Role - No Status		
Checked By:	NA	A-123 - MCC DesignA Design	1:200	08/11/202









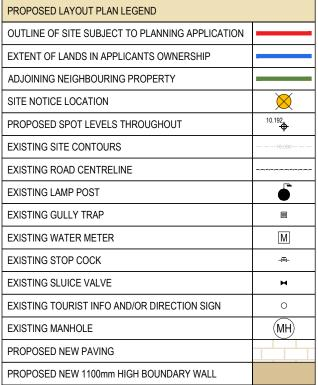
An Roinn Forbartha Tuaithe agus Pobail Department of Rural and Community Development

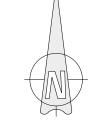


2040




An Ciste um Athghiniúint agus Forbairt Tuaithe Rural Regeneration and










SCALE 1:200

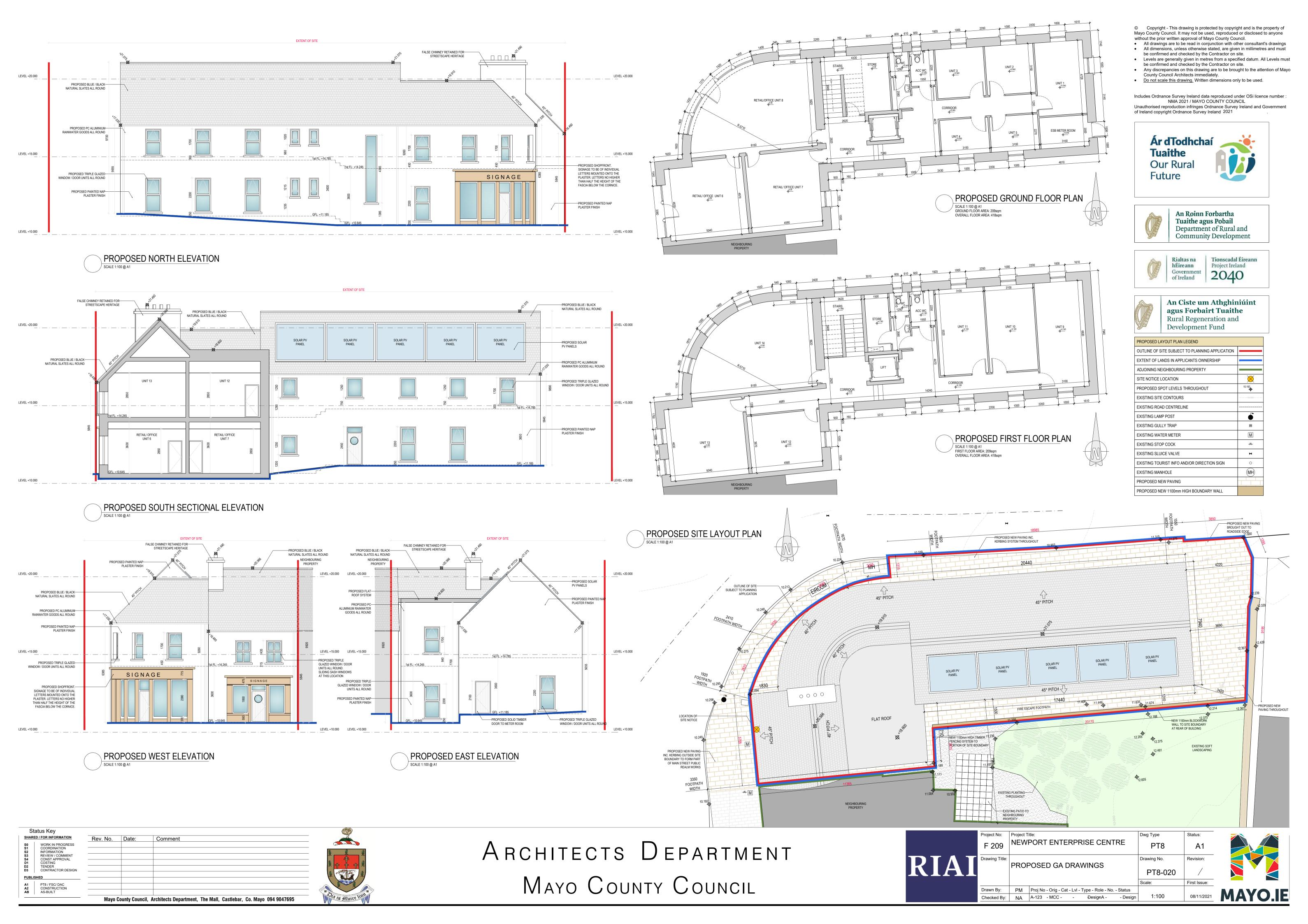


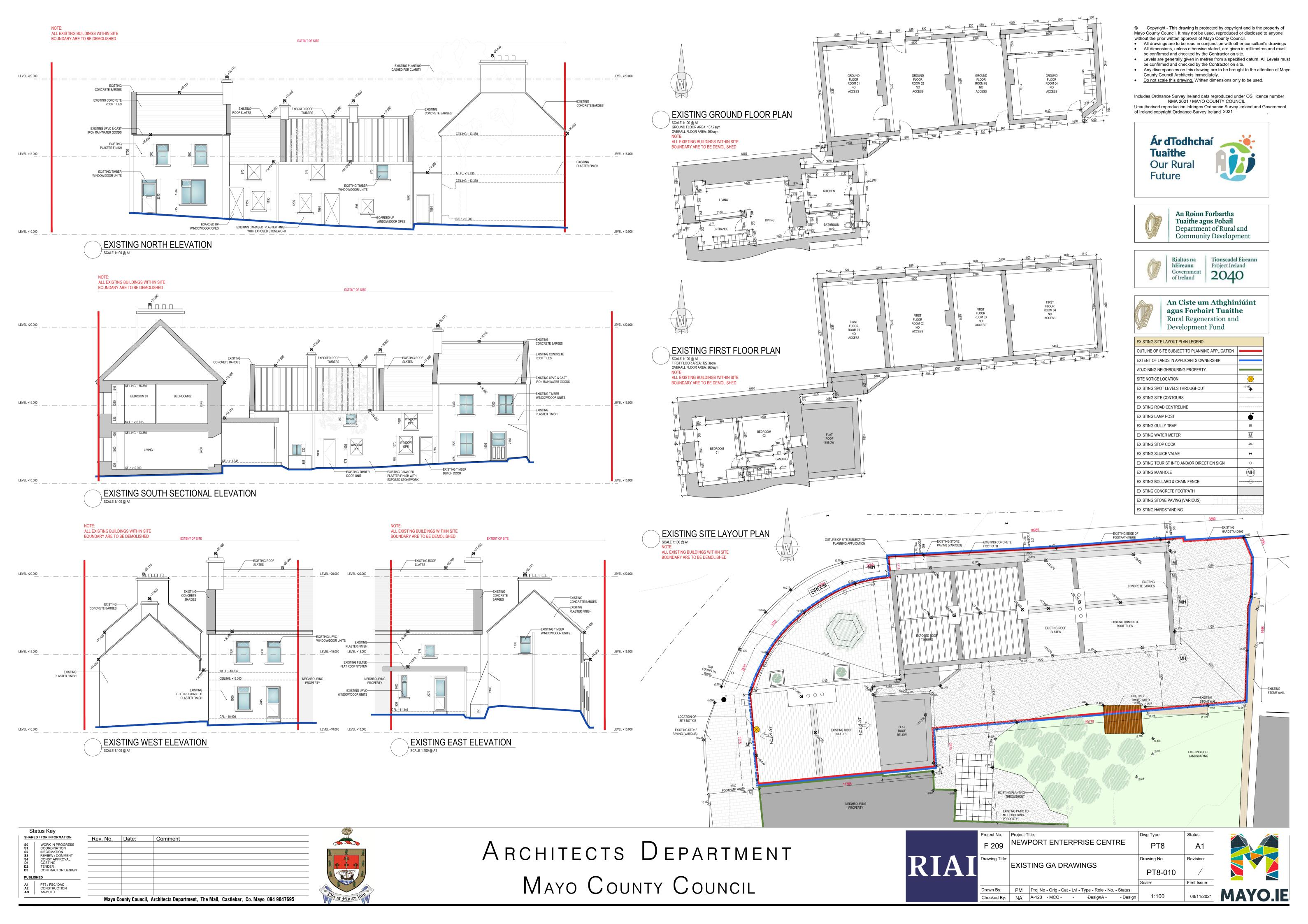
ARCHITECTS DEPARTMENT MAYO COUNTY COUNCIL




Project No:	Project T		Dwg Type	Status:
F209	NEW	PORT ENTERPRISE CENTRE	PT8	A1
Drawing Title:			Drawing No.	Revision:
	PROF	POSED SITE LAYOUT	PT8-025	/
			Scale:	First Issue:
Drawn By:	PM	Proj No - Orig - Cat - Lvl - Type - Role - No Status		
Checked By:	NA	A-123 - MCC DesignA Design	1:200	08/11/202









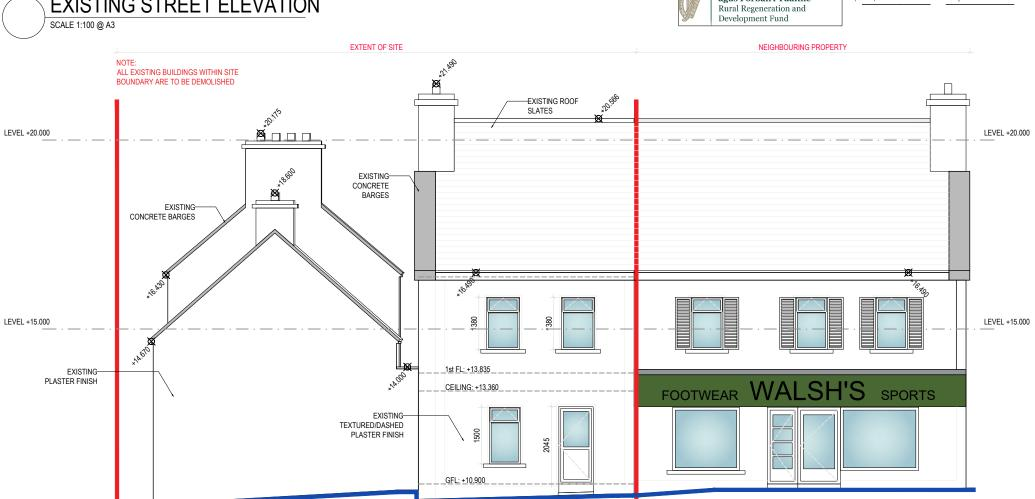
A1 PT8 / FSC / DAC A2 CONSTRUCTION AB AS-BUILT

LEVEL +10.000

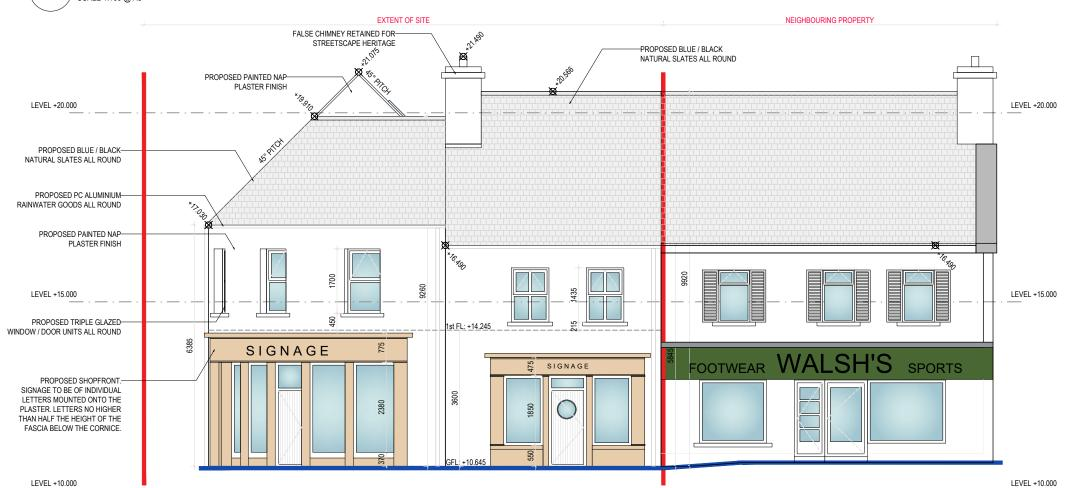
An Ciste um Athghiniúint

agus Forbairt Tuaithe











LEVEL +10.000

ARCHITECTS DEPARTMENT MAYO COUNTY COUNCIL



Project No:	Project T	itle:	Dwg Type	Status:
F 209	NEW	PORT ENTERPRISE CENTRE	PT8	A1
Drawing Title:		TING OTDEET ELEVATION	Drawing No.	Revision:
		TING STREET ELEVATION POSED STREET ELEVATION	PT8-030	/
			Scale:	First Issue:
Drawn By:	PM	Proj No - Orig - Cat - Lvl - Type - Role - No Status		
Checked By:	NA	A-123 - MCC DesigA Design	1:100	08/11/2021

